

Department of Fish and Game

HABITAT SECTION Fairbanks Regional Office

1300 College Road Fairbanks, AK 99701-1151 Main: 907.459.7289 Fax: 907.459.7303

FISH HABITAT PERMIT FH16-III-0234-GP AMENDMENT 1

ISSUED: April 7, 2021 EXPIRES: December 31, 2025

GENERAL PUBLIC

RE: Motorized Vehicle Stream Crossing at Traditional Ford Locations

MIDDLE FORK GULKANA RIVER DRAINAGE (Maps 1 and 2) Middle Fork Gulkana River (Stream No. 212-20-10080-2461-3171) Swede Lake Trail, Sec 11, T13N, R4W, CRM, Gulkana D-4 Crossing Coordinate (WGS84): 62.9164 N, -145.9274 W

Hungry Hollow (Stream No. 212-20-10080-2461-3171-4032) Middle Fork Trail, Sec 7, T13N, R3W, CRM, Gulkana D-4 Crossing Coordinate (WGS84): 62.9220 N, -145.8700 W

Gulkana River (Stream No. 212-20-10080-2461)

Paxson Lake Outlet, Sec 4 and 6, T12N, R2W, CRM, Gulkana D-4

Crossing Coordinate (WGS84): 62.8555 N, -145.6100 W

(WGS84): 62.8512 N, -145.6698 W

Mainstem Gulkana River Downstream of Confluence with Middle Fork Sec 6-7, T12N, R2W, CRM, Gulkana D-4

Crossing Coordinate (WGS84): 62.8460 N, -145.6690 W

(WGS84): 62.8280 N, -145.6642 W

Sec 22, T11N, R2W, CRM, Gulkana C-4

Crossing Coordinate (WGS84): 62.7233 N, -145.5785 W

Twelvemile Creek (Stream No. 212-20-10080-2461-3161) Sec 18 and 22, T12N, R3W, CRM, Gulkana D-4 Crossing Coordinate (WGS84): 62.8055 N, -145.7628 W (WGS84): 62.8161 N, -145.6681 W

WEST FORK GULKANA RIVER DRAINAGE (Maps 3-5)

Upper West Fork Gulkana River (Stream No. 212-20-10080-2461-3091)

Sec 25, T12N, R8W, CRM, Gulkana D-6

Crossing Coordinate (WGS84): 62.7860 N, -146.6540 W

- 2 -

GENERAL PUBLIC FH16-III-0234-GP-A1

Issued: April 7, 2021 Expires: December 31, 2025

Moose Creek (Stream No. 212-20-10080-2461-3091-4142) Sec 34, T12N, R7W Crossing Coordinate (WGS84): 62.7812 N, -146.5074 W, and Sec 9, T11N, R7W, CRM, Gulkana D-6 Crossing Coordinate (WGS84): 62.7530 N, -146.5477 W

Keg Creek (Stream No. 212-20-10080-2461-3091-4122) Sec 19 and 30, T12N, R6W, CRM, Gulkana D-5 Crossing Coordinate (WGS84): 62.8124 N, -146.4235 W (WGS84): 62.7980 N, -146.4330 W

Sec 12, T11N, R7W, CRM, Gulkana C-5 Crossing Coordinate (WGS84): 62.7428 N, -146.4382 W

Unnamed Creek (Stream No. 212-20-10080-2461-3091-4046) Sec 25, T11N, R6W, CRM, Gulkana C-5 Crossing Coordinate (WGS84): 62.7060 N, -146.2502 W

Victor Creek (Stream No. 212-20-10080-2461-3091-4042) Sec 36, T12N, R5W, CRM, Gulkana D-5 Crossing Coordinate (WGS84): 62.7812 N, -146.0712 W

West Fork Gulkana River (Stream No. 212-20-10080-2461-3091) Confluence of Victor Creek, Sec 17 / 20, T10N, R4W, CRM, Gulkana C-5 Crossing Coordinate (WGS84): 62.6398 N, -146.0233 W

Fish Lake Trail, Sec 6, T9N, R3W, CRM, Gulkana C-4 Crossing Coordinate (WGS84): 62.5870 N, -145.8538 W

Dog Creek (Stream No. 212-20-10080-2461-3091-4021-5020) Fish Lake-West Fork Trail Sec 5, T8N, R3W, CRM, Gulkana C-4 Crossing Coordinate (WGS84): 62.5008 N, -145.8360 W

Crosswind-Dog Lake Trail
Inlet of Dog Lake, Sec 26
Crossing Coordinate (WGS84): 62.4430 N, -145.9132 W, and
Outlet of Dog Lake, Sec 27, T8N, R4W, CRM, Gulkana B-4
Crossing Coordinate (WGS84): 62.4460 N, -145.9430 W

Inlet of Crosswind Lake, Sec 5 and 8, T7N, R4W, CRM, Gulkana B-5 Crossing Coordinate (WGS84): 62.4088 N, -146.0064 W (WGS84): 62.4064 N, -146.0048 W

Pursuant to AS 16.05.871(b), the Alaska Department of Fish and Game (ADF&G), Habitat Section, has determined that both the public interest and protection of fish and game will continue to be served with the issuance of this General Fish Habitat Permit Amendment authorizing the use of motorized vehicles to cross the described waterbodies. Wheeled or

Issued: April 7, 2021 Expires: December 31, 2025

tracked vehicles with a gross vehicle weight (GVWR) of 10,000 pounds or less are authorized to cross within a 500-foot centerline of the referenced traditional ford crossing sites.

Note: Any use of larger vehicles/equipment, or other use (water withdrawals/ etc.) within the described waterbodies, or any use within other natural waterbodies catalogued as anadromous not described herein requires an individual Fish Habitat Permit.

Anadromous Fish Act

The described waterbodies have been specified as being important for the spawning, rearing, or migration of anadromous fishes pursuant to AS 16.05.871(a). All catalogued streams provide spawning and/or rearing habitat for Chinook salmon, sockeye salmon, and/or steelhead trout, and the entire system supports resident species of fish such as Arctic grayling. Your project as proposed should not have adverse effects on anadromous fish or their habitat and should not obstruct the free passage of fish.

In accordance with AS 16.05.871(d), authorization is hereby given to cross the described waterbodies using the described limited vehicles subject to the following stipulations:

- 1) Summer stream crossings with vehicles shall be made from bank to bank in a direction substantially perpendicular to the direction of stream flow to the extent practicable and in a manner that precludes creation of barriers to efficient fish passage (ridging and/or rutting of streambed, etc.). No modifications to the banks of the stream are authorized via this permit.
- 2) Winter stream crossings shall occur when and where the ice is naturally frozen to the streambed or in areas where ice thickness is adequate to support equipment. Vehicles shall not enter open water during winter. Any ice/snow bridges and approach ramps constructed at stream crossings of any definable stream must be substantially free of extraneous material (i.e., soil, rock, wood, or vegetation). Any ice/snow bridge shall be breached and fill used for ramps shall be removed upon completion of use to facilitate breakup such that fish passage is maintained.

Permit Terms

This letter constitutes a permit issued under the authority of AS 16.05.871. Please be advised that this determination applies only to activities regulated by the Habitat Section of ADF&G; other agencies also may have jurisdiction under their respective authorities. This determination does not relieve you of your responsibility to secure other permits; state, federal, or local. You are still required to comply with all other applicable laws.

You are responsible for the actions of contractors, agents, or other persons who perform work to accomplish the approved project. For any activity that significantly deviates from the approved plan, you shall notify the ADF&G Habitat Section and obtain written approval in the form of a

permit amendment before beginning the activity. Any action that increases the project's overall scope or that negates, alters, or minimizes the intent or effectiveness of any provision contained in this permit will be deemed a significant deviation from the approved plan. The final determination as to the significance of any deviation and the need for a permit amendment is the responsibility of the ADF&G Habitat Section. Therefore, it is recommended that you consult the Habitat Section before considering any deviation from the approved plan.

Issued: April 7, 2021

Expires: December 31, 2025

You shall give an authorized representative of the state free and unobstructed access to the permit site, at safe and reasonable times, for the purpose of inspecting or monitoring compliance with any provision of this permit. You shall furnish whatever assistance and information the authorized representative reasonably requires for monitoring and inspection purposes.

In addition to the penalties provided by law, this permit may be terminated or revoked for failure to comply with its provisions or failure to comply with applicable statutes and regulations. You shall mitigate any adverse effect upon fish or wildlife, their habitats, or any restriction or interference with public use that the commissioner determines was a direct result of your failure to comply with this permit or any applicable law.

You shall indemnify, save harmless, and defend the department, its agents, and its employees from any and all claims, actions, or liabilities for injuries or damages sustained by any person or property arising directly or indirectly from permitted activities or your performance under this permit. However, this provision has no effect if, and only if, the sole proximate cause of the injury is the department's negligence.

You may appeal this permit decision relating to AS 16.05.871 in accordance with the provisions of AS 44.62.330-630.

Please direct questions about this permit to Habitat Biologist Todd Nichols at 907-459-7363 or todd.nichols@alaska.gov.

Sincerely,

Doug Vincent-Lang, Commissioner

BY: Audra L. J. Brase, Regional Supervisor

Habitat Section

Alaska Department of Fish and Game

ecc: Mark Somerville, ADF&G SF, Glennallen

Jeremy Botz, ADF&G CF, Cordova AJ Wait, ADNR MLW, Fairbanks Doug Cooper, USFWS, Anchorage Cory Larson, BLM, Glennallen GENERAL PUBLIC FH16-III-0234-GP-A1 - 5 -

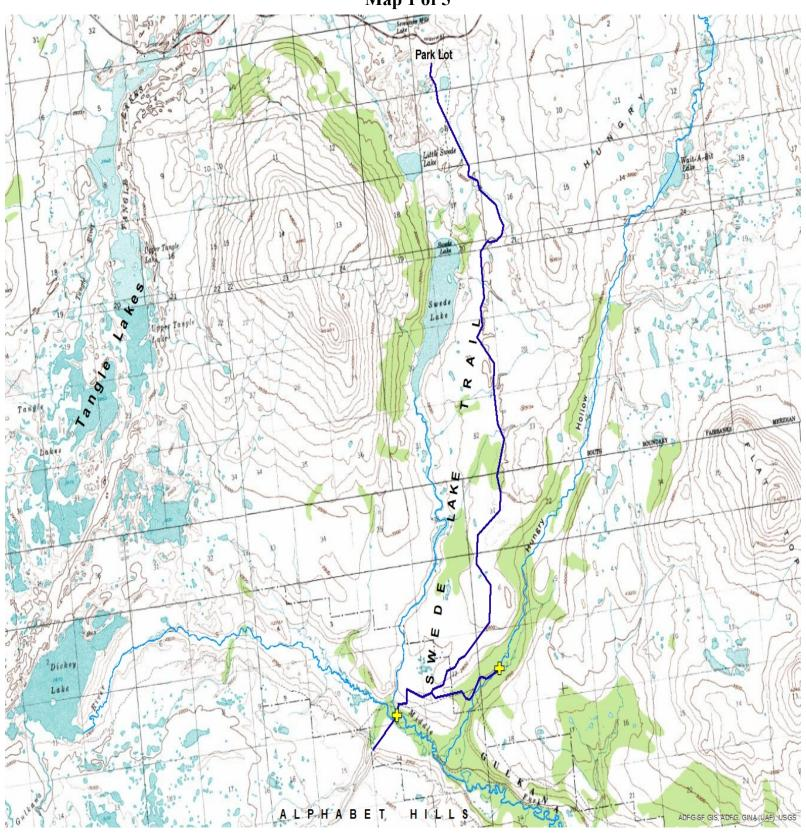
Issued: April 7, 2021 Expires: December 31, 2025

Tim Sundlov, BLM, Glennallen NOAA Fisheries, HCD, Anchorage AWT, Northern Detachment, Fairbanks Permit Coordinator, ADF&G SF Al Ott, ADF&G HAB, Fairbanks

tn/AB

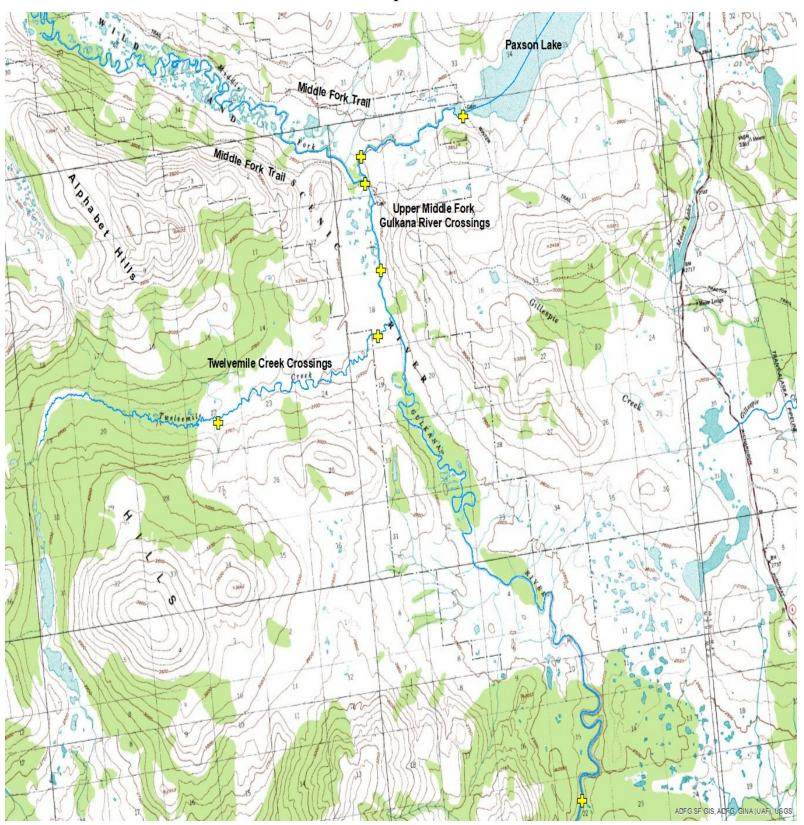
- 6 -





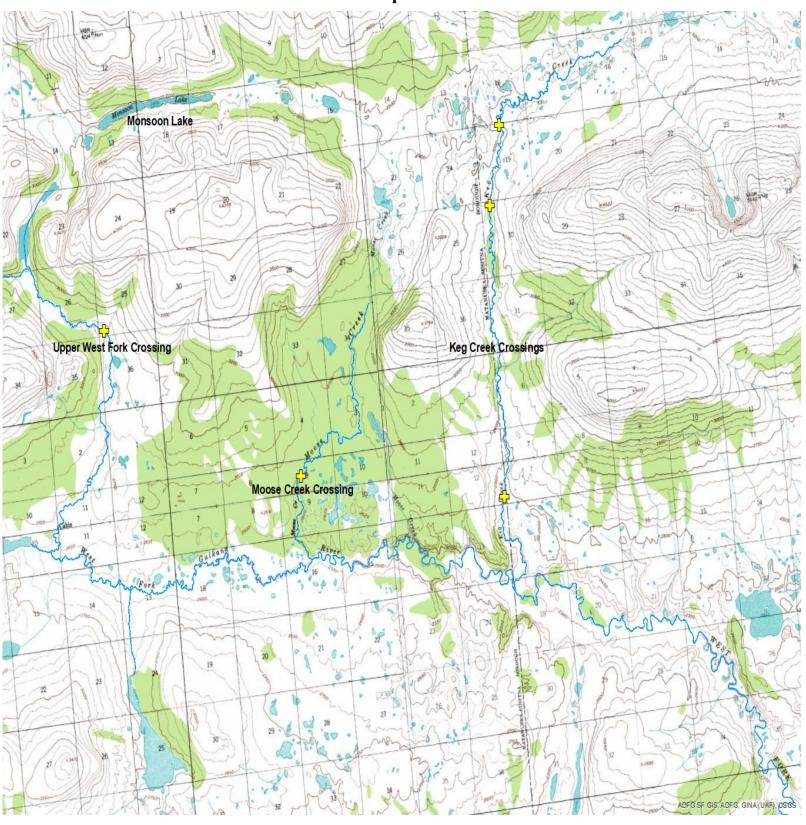
- 7 -

Map 2of 5



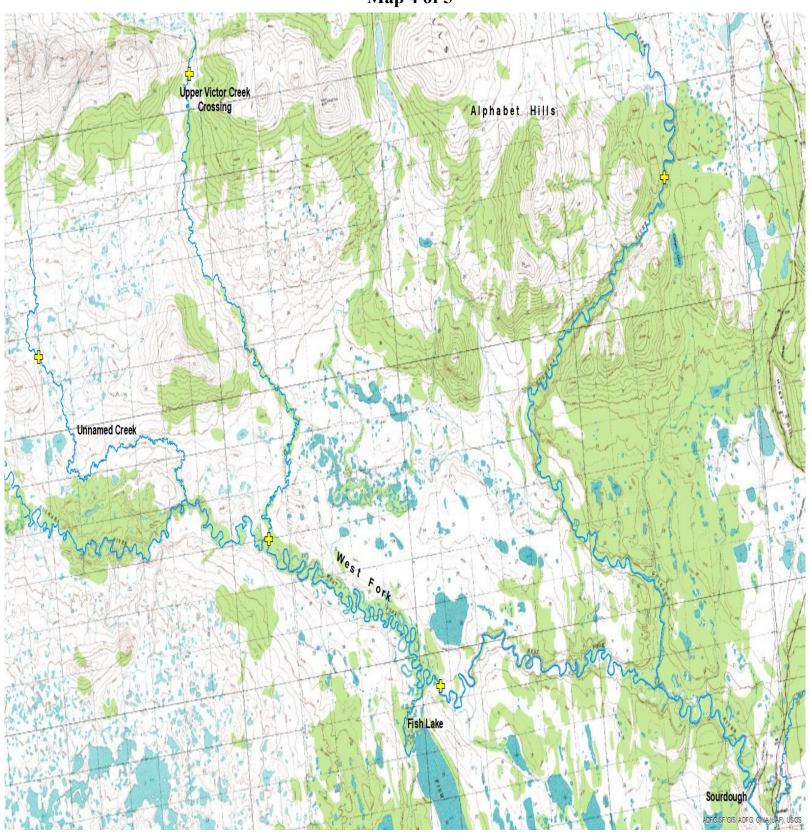
-8-

Map 3 of 5



- 9 -

Map 4 of 5



- 10 -

Map 5 of 5

